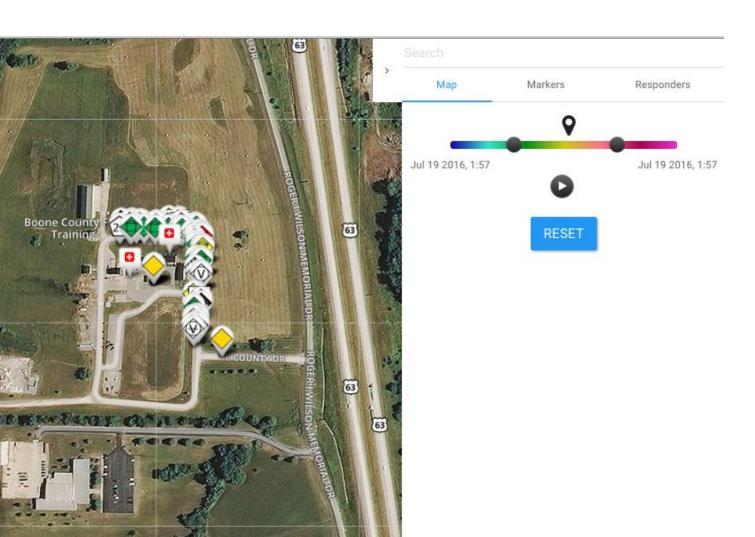


Problem Overview

- First responders need the ability to work together to effectively survey a scenario and provide treatment
- Situational awareness can decrease triage time and increase the total number of lives saved, while providing the most efficient distribution



Point-of-contact: calyamp@missouri.edu

July 2016

Static Geovisualization of Time

- Dynamic playback requires processing time, and relative times cannot be determined from paths
- Geovisualization over time through gradients provides:
 - Complements option of dynamic timeline playback
 - Spatial and temporal information about a scenario without continuous playback
 - Gradients are accessible to color blind users

of resources

Visualization Objectives

- Real-time location of responders and resources
- Real-time update of incident information
- Minimization of cognitive burden and facilitate information processing
- Allow for better allocation of resources

Markers, Paths, Dynamic Paths

- Mapping Space with Custom Markers
 - Ability to show patient and resource location with descriptions
 - Enhancing usability with 24 custom marker



No Color Blindness

Red Color Blindness

Green Color Blindness



Experiment and Results

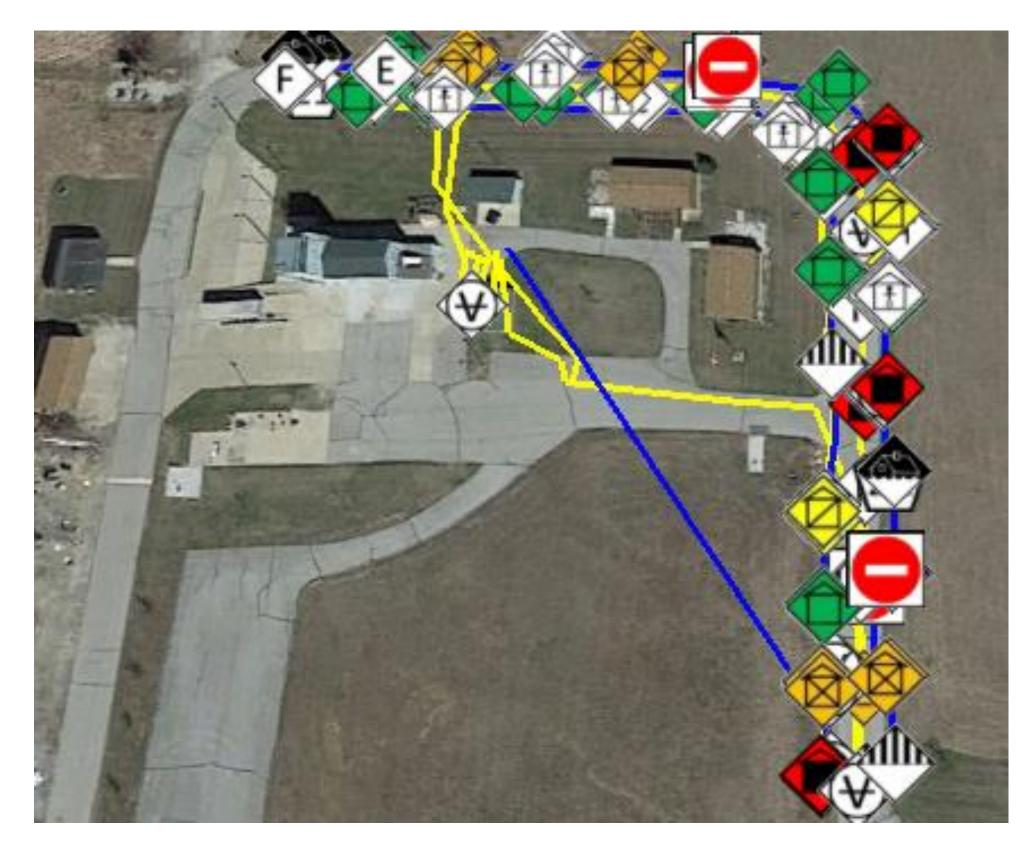
- Two search & rescue responders participated in three trials
- Trial One tested the current Task Force 1 Garmin solution, Trial Two tested Panacea with the Mobile View, and Trial Three tested Panacea with Recon lets
- Transmission of data QR codes through the Recon Jets relied on the internal camera, which produced overexposed images in direct sunlight, and the internal GPS which fell victim to GPS scatter



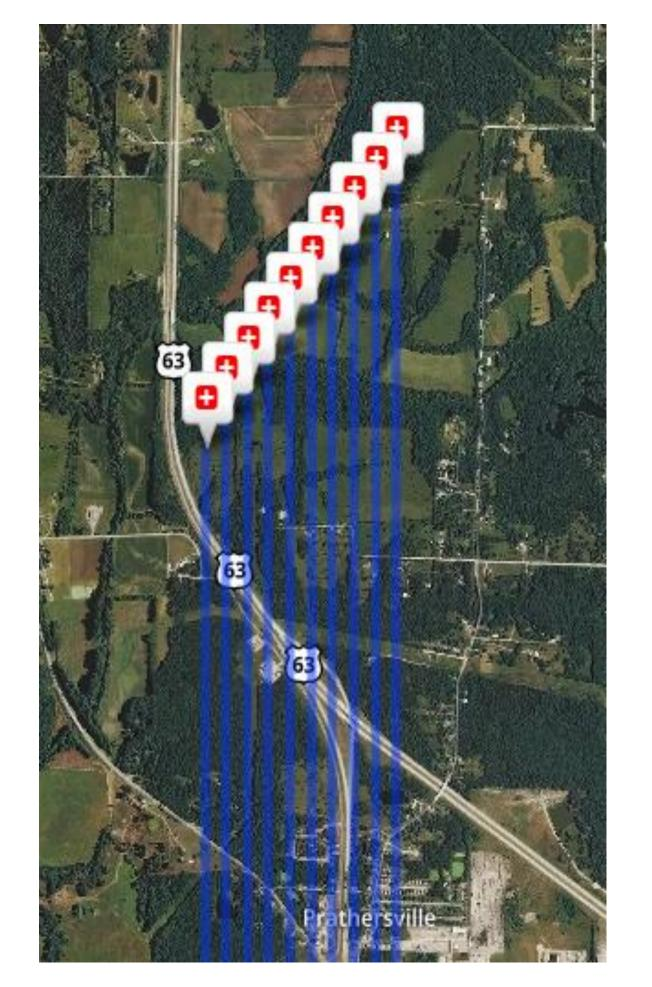
Trial One: Garmin System



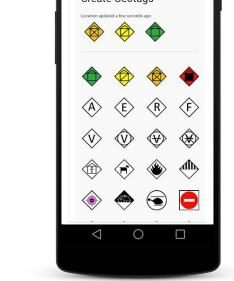
- symbols currently used by Task Force 1
- Ease in replacing and adding markers through a configurable JSON file
- Mapping Space in a Temporal Frame
 - Usage of static paths
 - Creates spatial awareness for complete past events without temporal precision or relativity
- Dynamic Spatiotemporal Filter
 - Ability to select a timespan for desired playback through a time slider
 - A dynamic play/pause button for toggling playback
 - Displays past, present, and future progression of resources







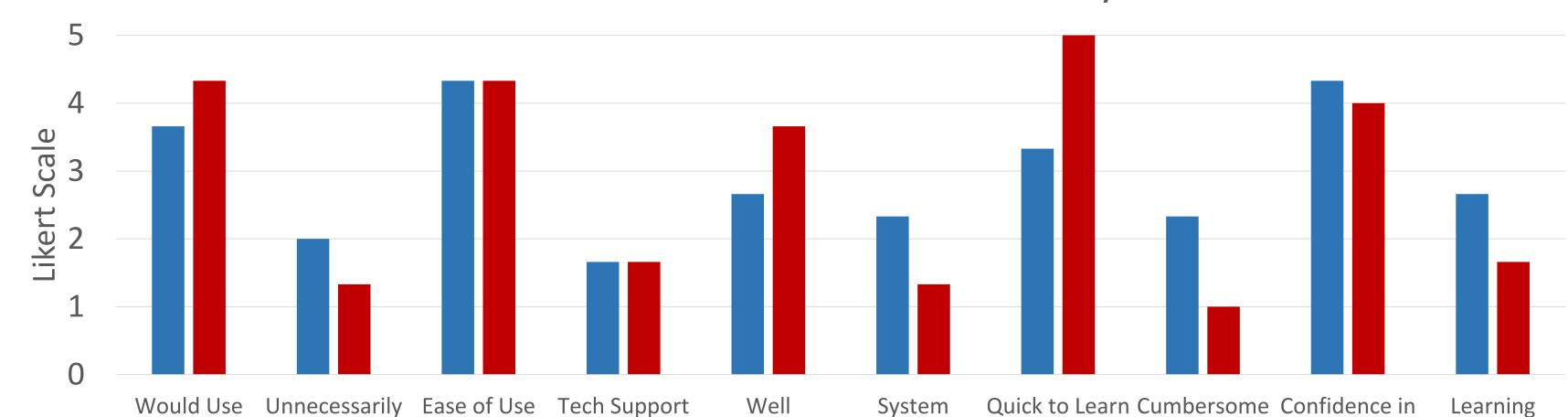
- Deemed unfit hardware for this use case
- Users completed a usability survey containing ten questions upon the completion of each trial
 - Measured on the Likert Scale with 1 being \bullet strongly disagree and 5 being strongly agree
 - Panacea outperformed or tied with the Garmin in \bullet usability in nine of ten categories



Trial Two: Mobile System



Trial Three: Garmin System



Panacea's Cloud vs. Garmin Usability

Google Earth View of Garmin Data

Frequently Integrated Inconsistency System Complex Curve Needed to Use System

> Panacea's Cloud Garmin

Acknowledgements



This material is based upon work supported by the Wallace H. Coulter Foundation, National Science Foundation under Award No. CNS-1359125, and University of Missouri. Any opinions, findings, and conclusions or recommendations expressed in this publication are those of the author(s) and do not necessarily reflect the views of the Wallace H. Coulter Foundation or the National Science Foundation.